

### **India Meteorological Department** (Ministry of Earth Sciences)

**BULLETIN NO.: 09 (BOB/07/2022)** 

TIME OF ISSUE: 1430 HOURS IST

DATED: 20.08.2022

FROM: INDIA METEOROLOGICAL DEPARTMENT (FAX NO. 24643965/24699216/24623220)

TO: CONTROL ROOM, NDM, MINISTRY OF HOME AFFAIRS (FAX.NO. 23093750)

**CONTROL ROOM NDMA (FAX.NO. 26701729)** 

**CABINET SECRETARIAT (FAX.NO.23012284, 23018638)** 

PS TO HON'BLE MINISTER FOR S & T AND EARTH SCIENCES (FAX NO.23316745)

SECRETARY, MOES (FAX NO. 24629777)

H.Q. (INTEGRATED DEFENCE STAFF AND CDS) (FAX NO. 23005137/23005147)

**DIRECTOR GENERAL, DOORDARSHAN (23385843)** 

**DIRECTOR GENERAL, AIR (23421105, 23421219)** 

**PIB MOES (FAX NO. 23389042)** 

**UNI (FAX NO. 23355841)** 

D.G. NATIONAL DISASTER RESPONSE FORCE (NDRF) (FAX NO. 26105912, 2436 3260)

**DIRECTOR, PUNCTUALITY, INDIAN RAILWAYS (FAX NO. 23388503)** 

CHIEF SECRETARY, ODISHA (FAX NO. 0674-2536660) CHIEF SECRETARY, WEST BENGAL (FAX NO. 033-22144328)

CHIEF SECRETARY, CHATTISGARH (FAX NO. 771-2221206)

CHIEF SECRETARY, JHARKHAND (FAX NO. 651-2400255)

CHIEF SECRETARY, GOVT. OF MADHYA PRADESH (FAX NO. 755-2441076)

CHIEF SECRETARY, GOVT. OF MAHARASHTRA (FAX NO. 022- 22028594)

CHIEF SECRETARY, GOVT. OF UTTAR PRADESH (FAX NO. 522- 2239283)

CHIEF SECRETARY, GOVT. OF RAJASTHAN (FAX NO. 0141-2227114)

CHIEF SECRETARY, GOVT. OF GUJARAT (FAX NO. 079-23250305)

#### Sub: Deep Depression over Southwest Jharkhand and adjoining Northwest Odisha & North Chhattisgarh

The Deep Depression over South Jharkhand and adjoining North Odisha moved westnorthwestwards during past 06 hours with a speed of 20 kmph and lay centered at 1130 hrs IST of today, the 20<sup>th</sup> August, 2022 over Southwest Jharkhand and adjoining Northwest Odisha & North Chhattisgarh near latitude 22.8°N and longitude 84.8°E, about 150 km west of Jamshedpur (Jharkhand), 70 km southwest of Ranchi (Jharkhand) and 120 km northeast of Jharsuguda (Odisha).

It would continue to move west-northwestwards across Jharkhand and North Chhattisgarh towards north Madhya Pradesh during next 24 hours and weaken gradually.

Forecast track and intensity are given in the following table:

Date/Time(IST)	Position (Lat. <sup>0</sup> N/ long. <sup>0</sup> E)	Maximum sustained surface wind speed (Kmph)	Category of cyclonic disturbance
00.00.00/4.400	·		
20.08.22/1130	22.8/84.8	45-55 gusting to 65	Deep Depression
20.08.22/1730	23.1/83.6	45-55 gusting to 65	Deep Depression
20.08.22/2330	23.4/82.4	40-50 gusting to 60	Depression
21.08.22/0530	23.7/81.2	40-50 gusting to 60	Depression
21.08.22/1130	23.9/80.0	40-50 gusting to 60	Depression

#### Warnings:

#### Rainfall:

20th August: Rainfall at most places with heavy to very heavy rainfall at a few places and extremely heavy rainfall at isolated places is very likely over North Chattisgarh & East Madhya Pradesh. Rainfall at most places is very likely with heavy to very heavy rainfall at a few places over Northwest Odisha, Jharkhand & Vidarbha. Rainfall at most places with heavy rainfall at isolated places is very likely over remaining parts of southwest Odisha, south Chhattisgarh and West Madhya Pradesh.

21<sup>st</sup> August: Rainfall at most places with heavy to very heavy rainfall at a few places and extremely heavy rainfall at isolated places is very likely over West Madhya Pradesh and adjoining East Madhya Pradesh. Rainfall at most places is very likely with heavy to very heavy rainfall at isolated places over East Rajasthan and heavy rainfall at isolated places is very likely over Chattisgarh & Vidarbha.

**22<sup>nd</sup> August:** Rainfall at most places with heavy to very heavy rainfall at a few places and extremely heavy rainfall at isolated places is very likely over East Rajasthan and heavy rainfall at isolated places is likely over West Rajasthan and North Gujarat region.

**23<sup>rd</sup> August:** Rainfall at most places with heavy to very heavy rainfall at isolated places is likely over South Rajasthan & adjoining North Gujarat.

**24**<sup>th</sup> **August:** Rainfall at most places with heavy heavy rainfall at isolated places is likely over Southwest Rajasthan.

#### Wind:

- ➤ **Squally wind speed reaching** 40-50 kmph gusting to 60 kmph is very likely over Northwest & adjoining westcentral Bay of Bengal and along & off Odisha, West Bengal & North Andhra Pradesh coasts during next 12 hours and decrease gradually thereafter.
- ➤ Squally wind speed reaching 35-45 gusting to 55 kmph is likely over south Jharkhand, northwest Odisha & adjoining areas of Gangetic West Bengal and North Chhattisgarh during next 12 hours and strong winds speed reaching 30-40 kmph gusting to 50 kmph is likely to prevail over North Chattisgarh & adjoining areas of Southwest Jharkhand & Northwest Odisha, Northeast Madhya Pradesh and Southeast Uttar Pradesh during subsequent 12 hours.

#### Sea condition:

Sea condition is likely to be rough to very rough over Northwest & adjoining westcentral Bay of Bengal and along & off Odisha, West Bengal & North Andhra Pradesh coasts till evening of today and improve thereafter.

### Fishermen warnings:

Fishermen are advised not to venture into Northwest & adjoining westcentral Bay of Bengal and along & off Odisha, West Bengal & North Andhra Pradesh coasts till evening of today.

# Damage expected over Chattisgarh, Madhya Pradesh & Northwest Odisha and Jharkhand:

- Damage to loose/unsecured structures. Some breaches in Kutcha road & embankments due to flooding.
- Damage to small trees like Banana, Papaya etc. and near coastal agriculture due to salt spray. Damage to standing crops and horticulture.
- Localized Flooding of roads, water logging in low lying areas and closure of underpasses.
- Reduction in visibility due to heavy rainfall.
- Disruption of traffic in major cities due to water logging in roads.
- Localized Landslide/Mudslides.
- It may lead to riverine flooding in some river catchments (for riverine flooding please visit Web page of CWC)

Next message will be issued at 2030 hours IST of today, the 20<sup>th</sup> August, 2022.

(M. Sharma) Scientist D, Cyclone Warning Division, New Delhi

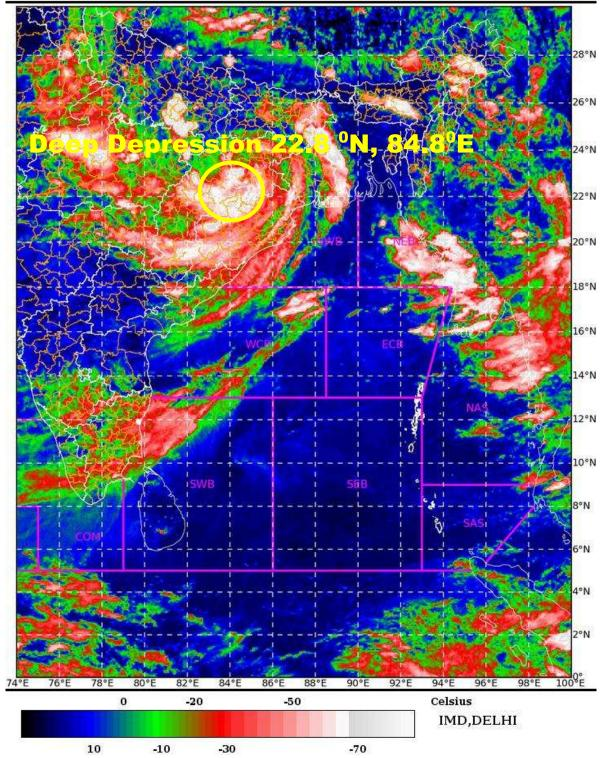
Copy to: ACWC Mumbai/ ACWC Kolkata/ ACWC Chennai/ CWC Bhubaneswar/CWCVisakhapatnam/ / MO Port Blair/MC Raipur/MC Bhopal/MC Hyderabad/RMC Nagpur/

LEGEND: Heavy Rainfall: 64.5 to 115.5mm, Very Heavy Rainfall: 115.6 to 204.4mm Most Places: more than 76% of total stations, Isolated Places: Less than 25% of total

SAT : INSAT-3D IMG IMG\_TIR1\_TEMP 10.8 um 20-08-2022/(0800 to 0826) GMT 20-08-2022/(1330 to 1356) IST

L1C Mercator







## **OBSERVED AND FORECAST TRACK ALONGWITH CONE OF UNCERTAINTY OF DEEP** DEPRESSION OVER SOUTHWEST JHARKHAND AND ADJOINING NORTHWEST ODISHA AND NORTH CHHATTISGARH BASED ON 0600 UTC OF 20<sup>th</sup> AUGUST, 2022



DATE/TIME IN UTC IST=UTC + 0530

L: LOW PRESSURE AREA

WML: WELL MARKED LOW PRESSURE AREA

D: DEPRESSION (17-27 KT) DD: DEEP DEPRESSION (28-33 KT) CS: CYCLONIC STORM (34-47 KT)

SCS: SEVERE CYCLONIC STORM (48-63KT)

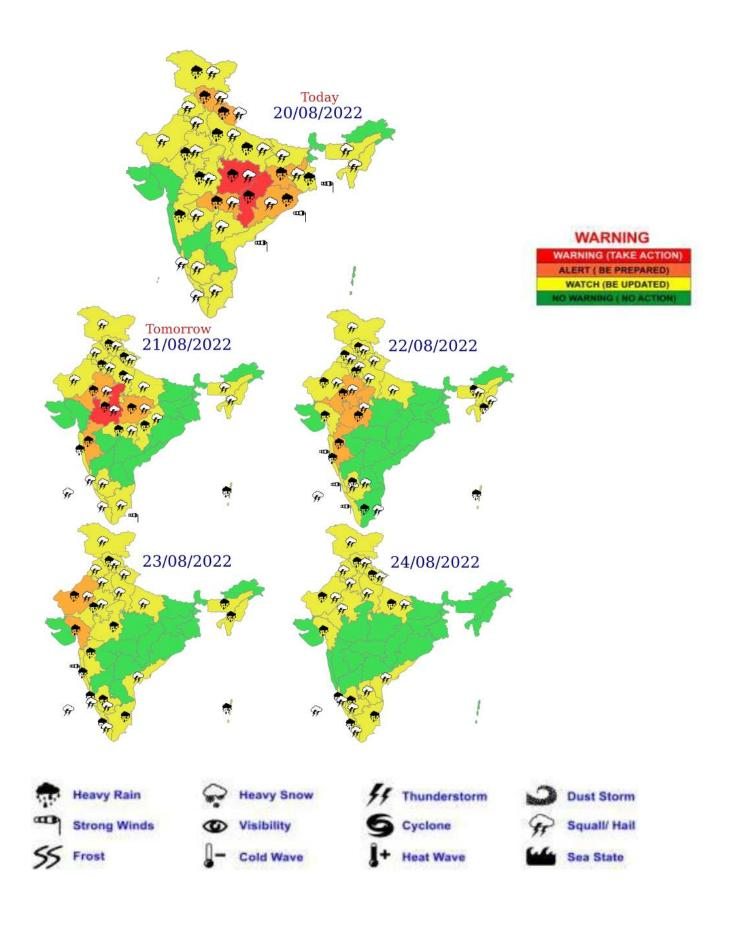
VSCS: VERY SEVERE CYCLONIC STORM (64-89 KT)

ESCS: EXTREMELY SEVERE CYCLONIC STORM (90-119 KT)

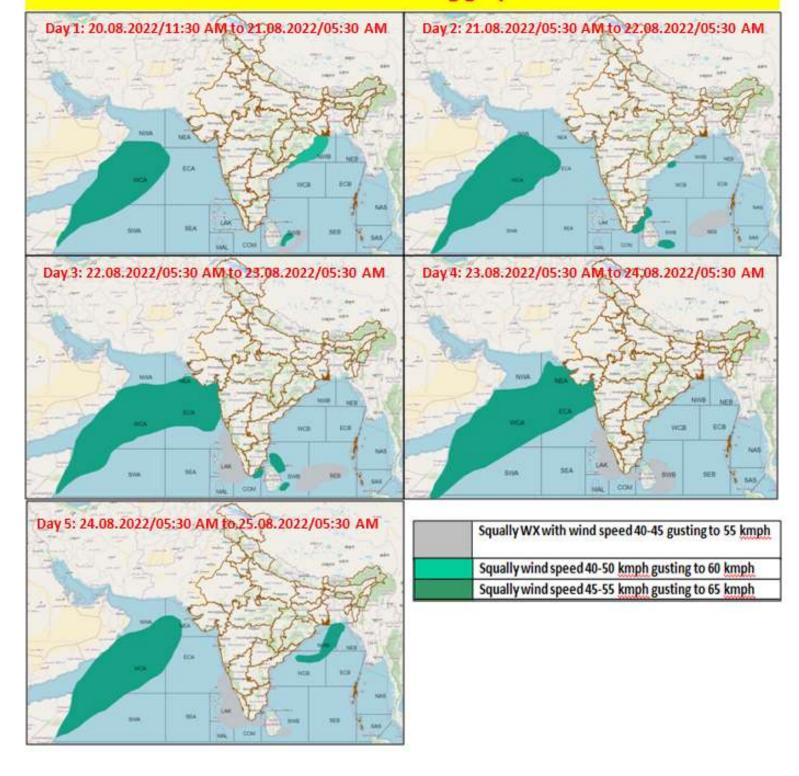
SuCS: SUPER CYCLONIC STORM ≥ 120 KT)



CONE OF UNCERTAINTY



## Fishermen warning graphics



# Probability of exceedance of maximum sustained winds ≥ 45 kmph

